Utah canyon country

Photographs by Alan Bailey

The canyon country of southern Utah is stunning, both for its scale and for the spectacular nature of its vivid scenery. Hopefully these images capture something of the majesty of this unique scenery

Copyright © 2019 Alan Bailey

You are welcome to download and view this pdf at no cost. However, neither the pdf and nor any images therein may be reproduced in any form, electronic or physical, without written permission from Alan Bailey

Bryce Canyon National Park









































Canyonlands National Park
























Fisher Towers & La Sal Mountains. Mesas from Onion Creek Road in the Colorado River Valley









Deadhorse Point overlook











Arches National Park















Scenes near Goblin State Park













Mesa top in Capitol Reef National Park



Mesa near Henrieville



Red Canyon



